

Asian Journal of Advances in Agricultural Research

Volume 23, Issue 3, Page 25-32, 2023; Article no.AJAAR.107383 ISSN: 2456-8864

Use of Satellite Data to Extract pH Values for Crop Planning and Management of Sorghum and Green Gram in Tharaka Nithi and Machakos Counties, Kenya

Manzi K. H. ^{a*}, Shadrack Ngene ^b and Joseph P. Gweyi-Onyango ^a

^a Department of Agriculture Science and Technology, Kenyatta University, Kenya. ^b Kenya Wildlife Service, Spatial Ecology and Biodiversity Monitoring, Kenya.

Authors' contributions

This work was carried out in collaboration among all authors. All authors read and approved the final manuscript.

Article Information

DOI: 10.9734/AJAAR/2023/v23i3464

Open Peer Review History:

This journal follows the Advanced Open Peer Review policy. Identity of the Reviewers, Editor(s) and additional Reviewers, peer review comments, different versions of the manuscript, comments of the editors, etc are available here: <u>https://www.sdiarticle5.com/review-history/107383</u>

Original Research Article

Received: 26/07/2023 Accepted: 02/10/2023 Published: 06/10/2023

ABSTRACT

Soil pH is one of the most important soil properties influencing plant growth and productivity. The pH of the soil affects nutrient availability, microbial activity, and soil structure. As a result, accurate soil pH measurement is critical for effective soil management, plant growth, and sustainable agriculture practices. This study was conducted by analyzing the Landsat 8 satellite images, soil data of field surveys, laboratory analyses and statistical computations. The research combined and integrated the soil data from survey and laboratory with Landsat 8 satellite images to build two multiple regression equations model to enable the comparison of the two datasets i.e., field data and satellite data. The field and satellite data depicted the soil pH to range between 6.4 -7.8 for

Asian J. Adv. Agric. Res., vol. 23, no. 3, pp. 25-32, 2023

^{*}Corresponding author: Email: manzikye@gmail.com;

green gram while that of sorghum study area was 6.5 to 7.5. Field data showed a very strong relationship between field and satellite data with R² for green gram soil pH being 0.91 while that for sorghum was 0.99. The positive relationship between field and satellite data is an indication that soil pH can be estimated from satellite thereby increasing the frequency of soil pH monitoring and as well as having a cost-effective and rapid method for soil pH determination.

Keywords: Soil pH; landsat 8; green gram; sorghum; satellite; climate smart.

1. INTRODUCTION

"The availability of certain nutrients and micronutrients, especially phosphorus and as well as biological activity, are influenced by soil pH" [1]. "The soil pH or the salt composition is affected by the initial soil parent material, category of plant cultivated, the climatic condition especially the volume of rainfall, and the soil age. Soil pH is an important variable as a quality indicator as it controls different biological and chemical processes happening in soil" [2]. "Soil pH measures the acidity or alkalinity which is critical in managing cropping process since it controls the nutrient availability for the crop. Thus the soil pH influences health of the crop and soil. Majority of the agricultural crops prefers a pH value between 5.4 and 7.4 range" [2]. "In agriculture activities, the pH of the soil is critical. Because it influences a range of chemical and biological processes, soil pH is a control variable in soils. It is a determination of the acidity or alkalinity of a soil. Soil salinity, alkalinity, and acidity all have an impact on soil and crop production" [3]. It reduces agriculture yield through limiting access to nutrients. Gogumalla et al. [3] indicates that "soil pH is useful to analyze in agriculture since it is an indication of soil acidification and overfertilization concerns". "It regulates the amount and quantity of soil minerals that plants require to thrive. Remote sensing plays an increasing role in near real-time soil, crop, and pest management" [4]. "Further this type of data has been used in enabling a better understanding of the in-field variability of soil and plant properties and subsequently optimize crop management to maximize crop performance and minimize environmental effects" [5].

"Improving soil fertility and moisture levels enhances soil ecosystem functions and food and pasture production in these regions. Encouraging farmers to join soil and water conservation groups, while providing economic incentives, could potentially accelerate the adoption of soil and water practices at the farm level through pulling resources together. Mapping of soil health characteristic such as pH will help improve soil health" [6]. "Arid and semiarid regions in Kenya are dominated by 10 soil Solanchaks, Solonetz, Cambisols, types; Leptosols, Vertisols, Arenosols, Fluvisols, Phoezems, Calcisols, and Gypsisols . Among the main soil fertility challenges in these soils are moisture stress, high erodibility, and low organic matter content, salinity, and sodium toxicity, the deficiencies of mainly N, P, Zn, and Fe, hence the vulnerability of over 14 million inhabitants to shocks of low crop and pasture the production" [6].

2. METHODOLOGY

2.1 Study Area

According to Fig. 1, the study area is Chiakariga and Katangi Ikombe wards in the Kenyan counties of Machakos and Tharakanithi. Bolt et al., (2019) and (Paper & Mugabe, 2016) have both shown that these areas are ideally suited for growing crops like sorghum and green gram. The region has experienced varying amounts of rainfall over time, with a start date that changes from year to year. Additionally, the temperature has been changing over time, which has had a significant effect on the soil moisture and evapotranspiration level. "Areas considered as arid and semi-arid zones in Kenya are known to cover agro-climatic zones (ACZs) IV to VII, with mean annual rainfall ranges between 150 mm and 550 mm per year for arid zones, and 550 mm and 850 mm per year in semi-arid zones", [7]. "High temperatures and high rates of evapotranspiration are evident throughout the year. ASALs occupy 88% of the land area in the country and are home to over 30% of the human population and at least 70% of the national livestock herd and over 65% of the wildlife. Due to the vast areas prone to drought, Kenya's vulnerability to food insecurity is highest among the pastoralists and small-scale agriculturalists in the ASALs of the country; whereas vegetation in the ASALs ranges across the country depending on altitudes and degree of aridity" [8].

"The soil characteristics are, over 50% of these soils were found to be clav loams and sandy loams and soil moisture holding capacity tends to increase with the clay content" [9]. "The bulk density generally increased with the soil depth. The hydraulic conductivity followed a similar trend. A good number of soils in the mountains, hills and uplands are brown to red, pulverized clay loam to clay at the depth of 0 to 20 cm. Increased bulk density with the soil depth explained increased compaction, hence reduction in macrospores. The footbridges on the southern slopes have moderately deep to deep clay loam to clay soils with favourable physical and chemical properties" (Paper & Mugabe, "On the lower slopes are shallow to 2016). moderately deep calcareous soils with texture of stony, gravelly, sandy clay loam to sandy clay. At the middle upper slopes, the soils are clay loam. On the lowest slopes, the soils are brown, friable clay and in some areas they are stony and shallow" (Paper & Mugabe, 2016).

2.2 Materials

Data sets for soil pH characteristics were extracted from the International Soil Reference and Information Centre (ISRIC) soil database. Field data collection through soil sampling of various farms in the study area. The data was taken to the lab for analysis of the soil pH using a pH meter.

2.3 Method

This is a Standard Operating Procedure for determining pH in soil that has been developed and validated. This standard method employs a soil: water ratio of 1:2.5 [10,11]. The soil pH was measured in terms of hydrogen ion concentration (more precisely, activity) of the soil-water or soilsalt suspension system, with H2O molecules dissociating into H+ and OH- ions contributing only a small fraction to the solution pH. Under 'normal' conditions, only one out of every ten million molecules (10-7) is dissociated, pH is defined chemically as the decimal logarithm of the reciprocal of hydrogen ion activity, H+ [11]. This definition was adopted because ion selective electrodes used to measure pH respond to activity.

$$pH = -log 10 [\alpha H+] = log (1/[\alpha H+]).$$

The values were documented based on GPS farm data as shown in Fig. 1- in this section.

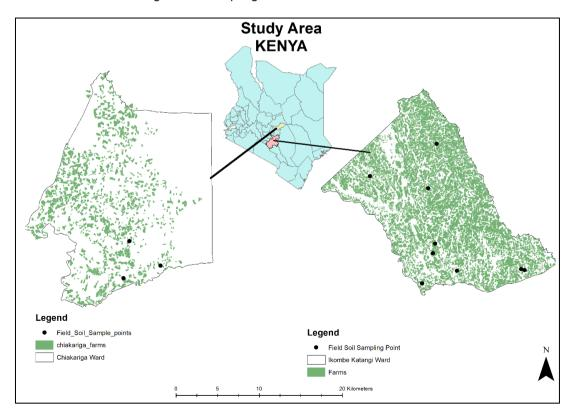


Fig. 1. Study area for Chiakariga and Ikombe Katangi ward

Crop	Observed soil PH	Estimated soil PH
Green grams	6.5	6.4
Green grams	7.1	6.4
Green grams	7.8	6.8
Green grams	7.2	7.5
Green grams	7.5	7.0
Green grams	7.0	7.0
Green grams	7.9	6.9
Green grams	7.8	7.6
Green grams	7.8	7.8
Sorghum	7.8	6.8
Sorghum	7.6	6.5
Sorghum	7.9	7.0

Table 1. Observed and estimated soil ph data

3. RESULTS

The data extracted from the satellite image and the field data are shown in Table 1. The soil pH estimated data was validated using field data and the results are presented in Fig. 2. a & b for Ikombe-Katangi study area and Chiakariga area respectively. The data used in the validation is shown in Table 1. The R2 for green gram for the soil pH was 0.9141 while that for sorghum was 0.9944 showing high correlation with the field data. The soil pH range from satellite data for green gram study area was estimated at 6.4 -7.8 while that of sorghum study area was 6.5 to 7.5 and is shown in Fig. 3 a and b.

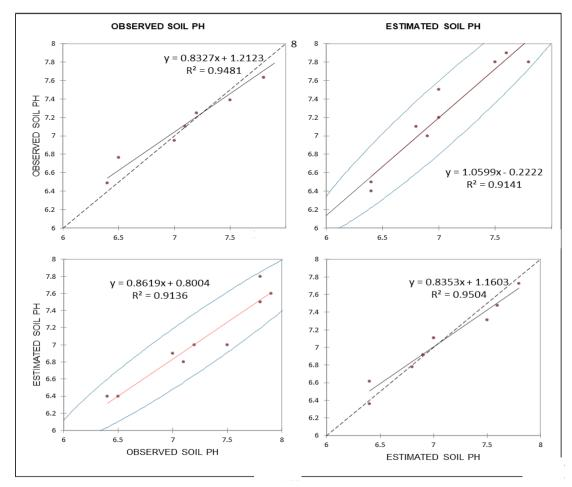


Fig. 2a. R2 results for remote sensing-based Soil pH correlations with sorghum field data

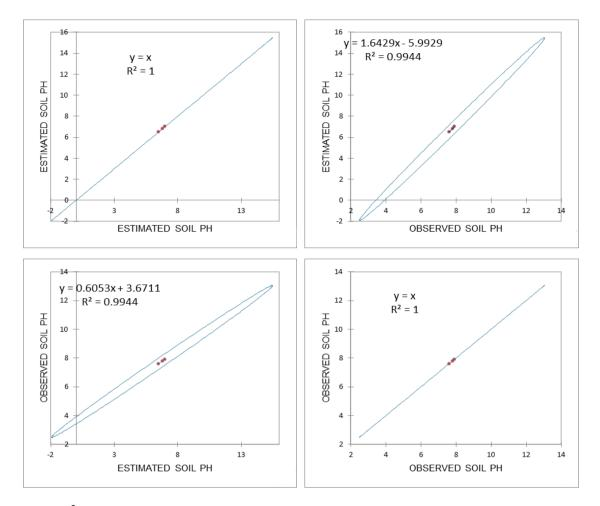


Fig. 2b. R² results for remote sensing-based Soil pH correlations with Green gram field data

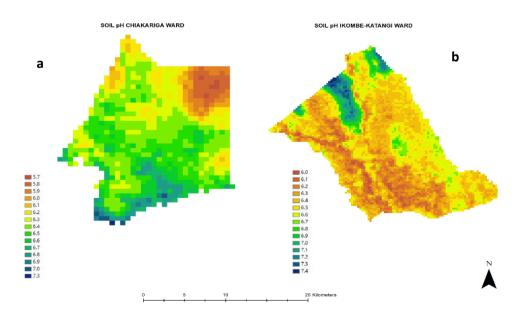


Fig. 3. a and b: soil pH data from satellite data for Chiakariga and Ikombe-Katangi wards in Tharaka Nithi and Kitui counties respectively

4. DISCUSSION

On the other hand, Karienye et al. (2019) points out that semi-arid and arid areas to be good for sorghum production. Ecological requirements of green gram according to (Mugo et al 2016) recommends that the soil be well drained loamy to sandy loamy soil, the pH should be 6.0 to 7.0 in well-drained soil (Mugo et al., 2016) in the research for identification of suitable land for green gram production in Kenya, optimum conditions were found to be well drained soils, soil pH of 6.2 to 7.0, Loam to sandy loam soil and slope of between 0-10%.

Soil pH is critical for understanding soil health, which influences crop yields, crop suitability, plant nutrient availability, and soil microorganism activity [3].

According to the study by (Wimalasiri et al. 2020), Soil pH was found to be important in the MONICAH agro-ecosystem model for yield estimation. It was noted that soil pH and alongside other parameters affect crop growth. The values of soil pH were found to have high correlation with the field data as shown in Fig. 2. a and b. Rainfall has emerged as very critical in the determination of crop yield, (Makowski et al., 2006). The soil pH was assessed for the Ikombe-Katangi and Chiakariga study area. The results showed that, the soil pH ranged from 6.0 to 6.7 for both study areas as shown in Fig. 2. a and b. The uptake in sorghum is influenced by soil pH and the drainage of the soils, as documented in the sorghum manual for semi-arid area of Kenya by the Ministry of Agriculture, Livestock and Fisheries Kenva. Checking these parameters is crucial for the performance of crop in the field. In (Sustainabilitv another study by 2020) parameters such as rainfall, soil pH, soil drainage, soil texture and temperature were used in the investigation of suitable areas for crop irrigation. Wenner (1983) in the investigation of suitable areas of cropping in Nepal, soil texture, soil pH, soil drainage and slope were used, among other factors. The study by Ghazali et al., [1] in conclusion confirmed the ability to estimate the soil pH from Landsat satellite data using band blue, green, red shortwave infrared for paddy rice fields. The fertility of the soil is determined by quality of the physical properties of the soil such as soil pH, [12]. Gogumalla, et al., [3] confirmed the ability to estimate the soil pH from open source data such as sentinel 1, 2 and Landsat data. In his study it was confirmed that satellite data with high spatial, spectral and

temporal resolutions can estimate soil pH with fairly good accuracy.

According to [13] soil pH plays an important role in agricultural activity through the alterations of mineral concentration in the soil. These minerals such as Boron, Manganese, Copper, Zinc and Iron affects the plants growth. This was also confirmed by [14] in his study on the interaction of pH and phosphors efficacy in crop production. The concentration of phosphorus declines in very high pH. Wani et al., [6], discusses the importance of soil mapping especially the soil characteristics that determines the status of the soil and hence providing information on required nutrients for production. Some of the soil mapping characteristics advocated for in this study is soil pH [15-20]. The concentration of Boron, Manganese, Cooper, Zinc and Iron in acidic soils is higher than in the alkaline condition, [13]. Soil pH is controlled by soil colloids whose influence comes from clay, organic matter and oxides, [9].

5. CONCLUSION

The integration of satellite and insitu data for monitoring soil pH which plays a critical role in the availability of nutrients for crops is important. Crop production in these particular areas should be done in a way that ensures soil pH plays a critical role in choice of areas for specific crops. Free sources of satellite data as such used in this study should be utilized to enable farmers make better decision and planning for their farms. It is important to conclude that soil pH is very important for crop planning in semi-arid and arid area of Tharaka Nithi and Machakos counties in Kenya.

COMPETING INTERESTS

Authors have declared that no competing interests exist.

REFERENCES

- Ghazali, Mochamad Firman, Ketut Wikantika, Agung Budi Harto, Akihiko Kondoh. Generating Soil Salinity, Soil Moisture, Soil PH from Satellite Imagery and Its Analysis. Information Processing in Agriculture. 2020;7(2):294–306. Available:https://doi.org/10.1016/j.inpa.201 9.08.003
- 2. Natarajan V, Anantha M, Sunil Kumar V, Tamizhazhagan, Chevdumoi RM.

Prediction of Soil Ph from remote sensing data using gradient boosted regression analysis. Journal of Pharmaceutical Negative Results. 2022;13(6):29–36. Available:https://doi.org/10.47750/pnr.2022.13.S06.005

- Gogumalla, 3. Pranuthi, Srikanth Rupavatharam, Aviraj Datta, Rohan Khopade, Pushpajeet Choudhari, Ramkiran Dhulipala, Sreenath Dixit. Detecting Soil PH from Open-Source Remote Sensing Data: A Case Study of Angul and Balangir Districts. Odisha State. Journal of the Indian Society of Remote Sensing. 2022;50(7):1275-90. Available:https://doi.org/10.1007/s12524-022-01524-9
- Mulla, David J. Twenty Five Years of remote sensing in precision agriculture: Key Advances and Remaining Knowledge Gaps. Biosystems Engineering. 2013; 114(4):358–71. Available:https://doi.org/10.1016/j.biosyste mseng.2012.08.009
- Ge Yufeng, Alex Thomasson J, Ruixiu Sui. Remote Sensing of Soil Properties in Precision Agriculture: A Review. Frontiers of Earth Science. 2011;5(3):229–38. Available:https://doi.org/10.1007/s11707-011-0175-0
- Wani SP, Chander G, Bhattacharyya T, Patil M. Soil health mapping and direct benefit: Transfer of fertilizer subsidy, research report IDC-6; 2016.
- Nyuma, Henry Tamba, Harrison Churu. A Review on Challenges and Opportunities in Management of Soils of Arid and Semi-Arid Regions of Kenya. East African Journal of Environment and Natural Resources. 2022;5(1):303–17. Available:https://doi.org/10.37284/eajenr.5. 1.840
- Wang XX, Liu S, Zhang S, Li H, Maimaitiaili B, Feng G, Rengel Z. Localized ammonium and phosphorus fertilization can improve cotton lint yield by decreasing rhizosphere soil pH and salinity. Field Crops Research. 2018;217: 75–81.
- Delgado A, Gomez JA. The soil. Physical, chemical and biological properties. In: Villalobos FJ, Fereres E, editors. Principles of agronomy for sustainable agriculture. Springer International Publishing AG. 2016;15–27.
- 10. Chacha Robin. Standard operating procedure title: Method for analysing soil

ph in water standard operating procedures method for analysing soil ph in water. 2014;3–12.

Available:http://worldagroforestry.org/resea rch/land-health

- 11. Schofield RK, Taylor AW. The measurement of soil pH. Soil Science Societyof America Journal. 1955;19(2): 164-167.
- Rowell DL. Soil Sciences: Methods and Applications (Longman, London, England); 1994.
- Jones JB. Soil pH, liming, and liming materials. In: Agronomic handbook management of crops, soils and their fertility. Washington DC: CRC Press. 2002; 237–51.
- 14. Von Tucher S, Ho[°]rndl D, Schmidhalter U. Interaction of soil pH and phosphorus efficacy: Long-term effects of P fertilizer and lime applications on wheat, barley, and sugar beet. Ambio. 2018;47(1):41– 49.
- Bousbih Safa, Mehrez Zribi, Charlotte Pelletier, Azza Gorrab, Zohra Lili-Chabaane, Nicolas Baghdadi, et al. Soil Texture Estimation Using Radar and Optical Data from Sentinel-1 and Sentinel-2. Remote Sensing. 2019;11(13). Available:https://doi.org/10.3390/rs111315 20
- Muya EM, Obanyi S, Ngutu M, Sijali IV, Okoti M, Maingi PM, Bulle H. The physical and chemical characteristics of Soils of Northern Kenya Aridlands: Opportunity for Sustainable Agricultural Production Biophysical Characterization Was Carried out in the Mountain and Oasis Areas within the Northern Kenya Arid Lands with a Vi. Journal of Soil Science and Environmental Management. 2011;2 (1):1– 8.

Available:http://www.academicjournals.org/ JSSEM

- Salim, Pauziyah Mohammad, Noramirah Samsuddin, Ummi Atiqah Alias, Muhammad Zamir Abdul Rasid, Hasliana Kamaruddin. Utilising Landsat-8 OLI in Determining Soil PH Using Single and Combination Band Method for Paddy Fields Area in Malaysia. IOP Conference Series: Earth and Environmental Science. 2022;1051(1). Available:https://doi.org/10.1088/1755-1315/1051/1/012029
- 18. Verheye Willy. Soils of arid and semi-arid soils. Land Use, Land

Manzi et al.; Asian J. Adv. Agric. Res., vol. 23, no. 3, pp. 25-32, 2023; Article no.AJAAR.107383

Cover and Soil Sciences. 2009;VII:67-95.

 Zhao Jinling, Dacheng Wang, Dongyan Zhang, Juhua Luo, Wenjiang Huang. Assessing the soil fertility using landsat TM Imagery and Geospatial Statistical Analysis. Advanced Materials Research. 2012;347–353:3559–63. Available:https://doi.org/10.4028/www.scie ntific.net/AMR.347-353.3559

20. Zhang Y, Sui B, Shen H, Wang Z. Estimating temporal changes in soil pH in the black soil region of Northeast China using remote sensing. Computers and Electronics in Agriculture. 2018;154:204– 212.

© 2023 Manzi et al.; This is an Open Access article distributed under the terms of the Creative Commons Attribution License (http://creativecommons.org/licenses/by/4.0), which permits unrestricted use, distribution, and reproduction in any medium, provided the original work is properly cited.

Peer-review history: The peer review history for this paper can be accessed here: https://www.sdiarticle5.com/review-history/107383